
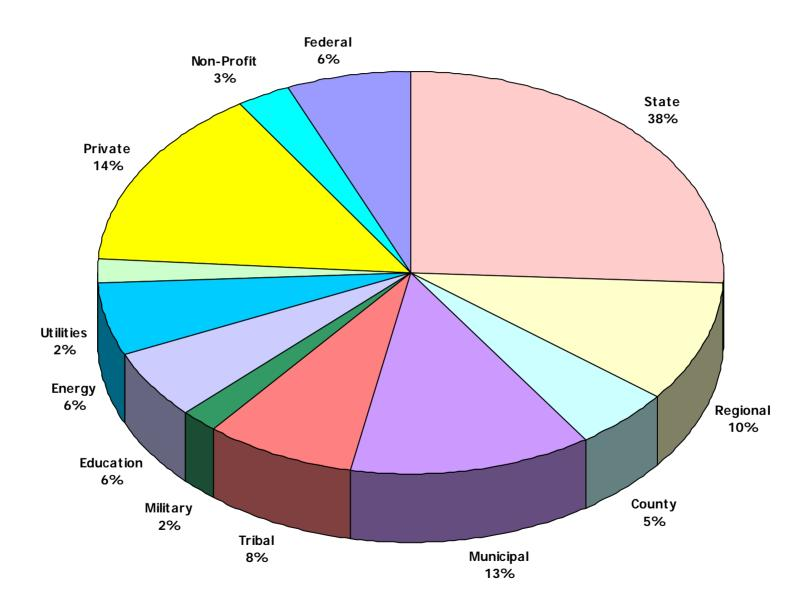
Oklahoma GIS Needs Assessment

Survey Results

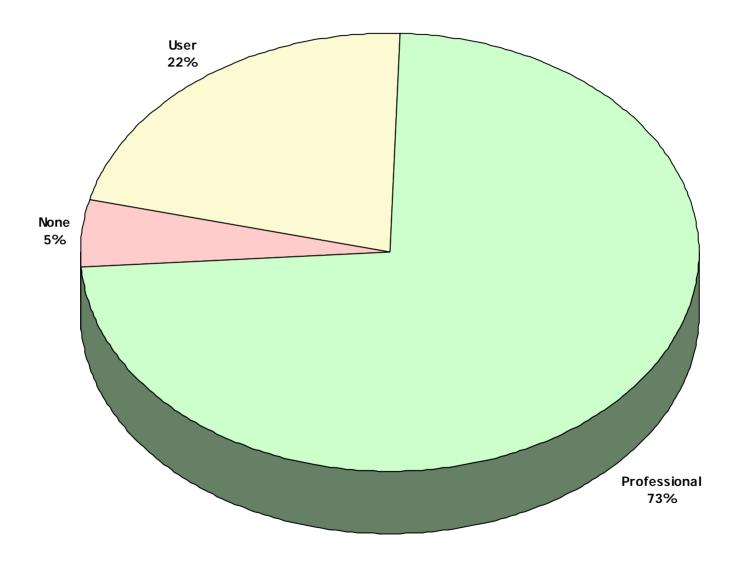


Charts & Graphs

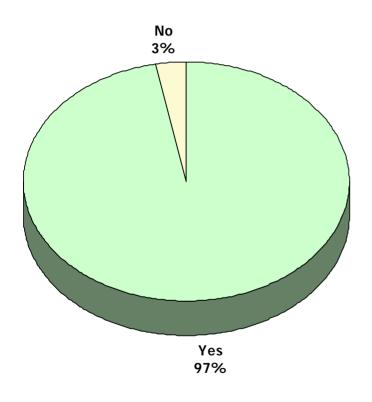
2. Organization Activity

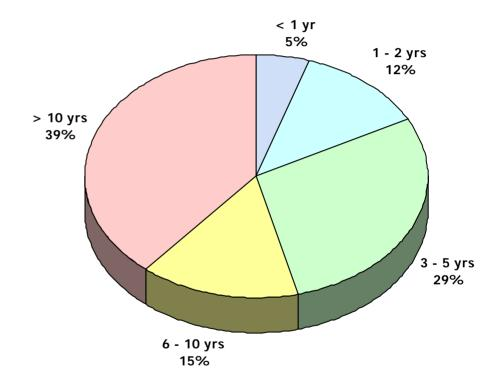


3. GIS Expertise Level

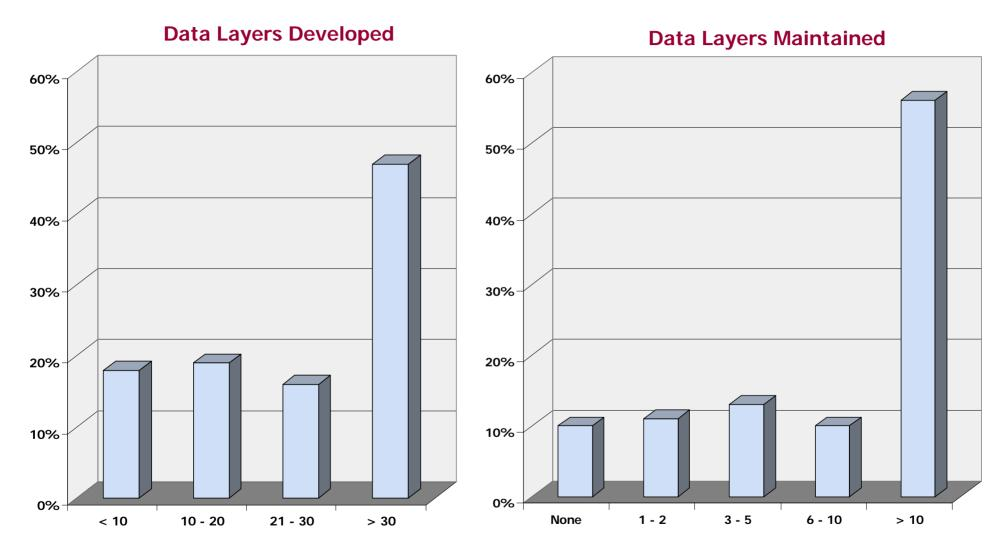


4 & 5. Organization Using GIS & How Long





12 & 13. Data Layers in GIS vs Data Layers Developed & Maintained

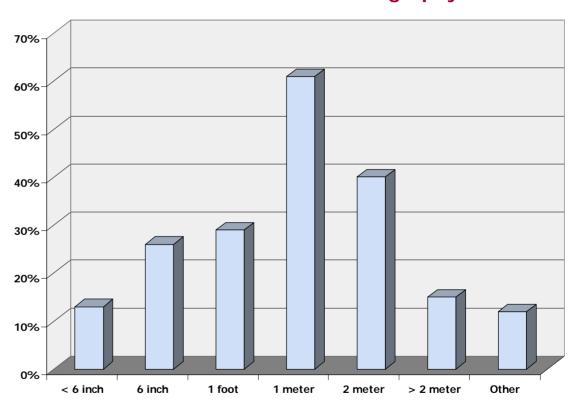


14 & 15. Aerial Photography Use & Resolution Used

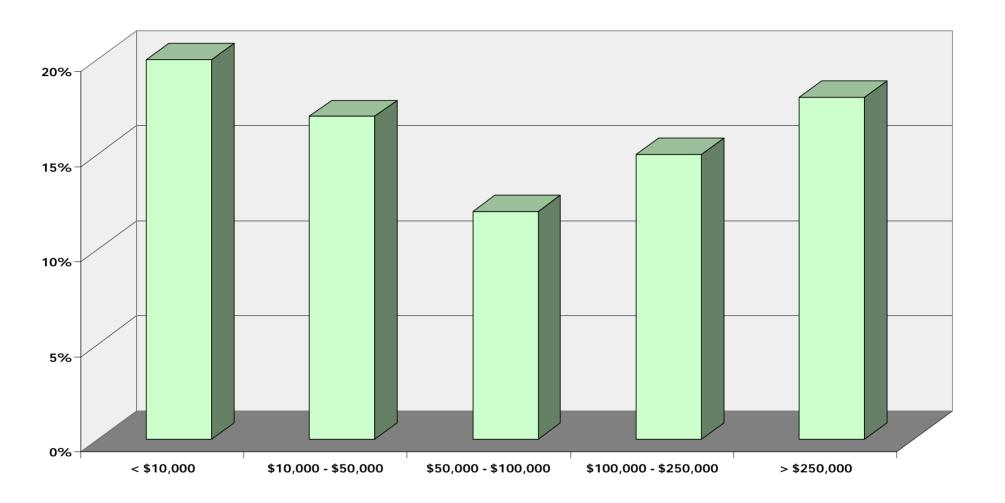
Aerial Photography Used



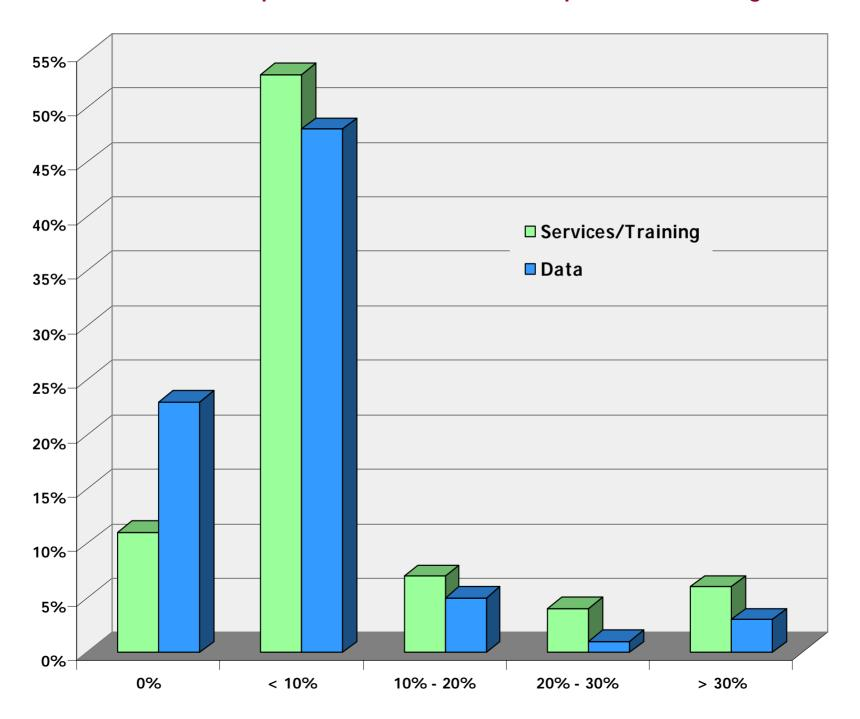
Resolution of Aerial Photography Used



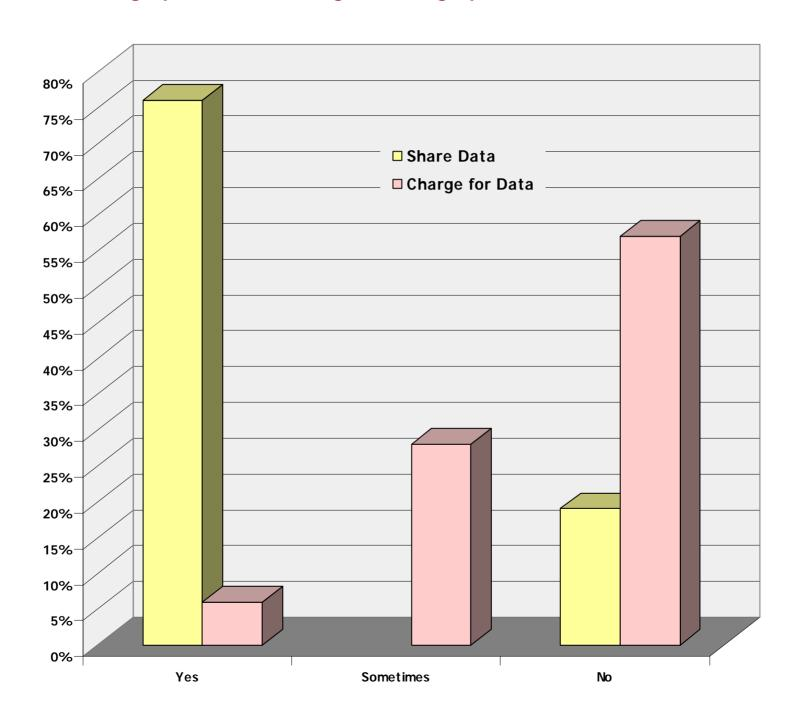
21. Estimated Annual Expenditures for All GIS Activities for the Last Year



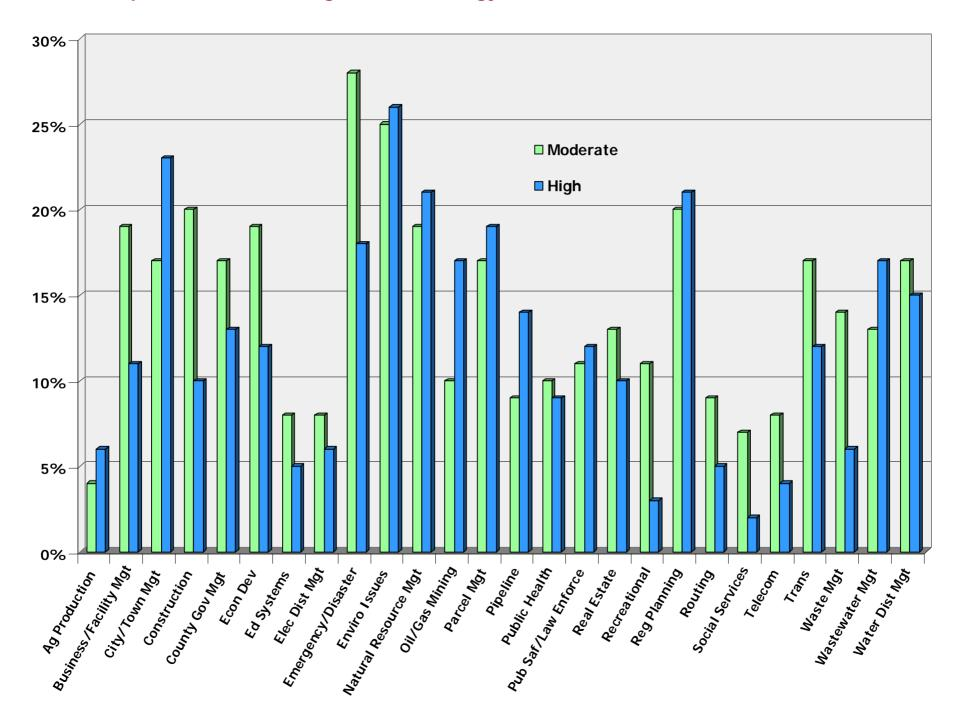
22 & 23. Estimated Annual Expenditures for GIS Activities Spent Outside of Organization



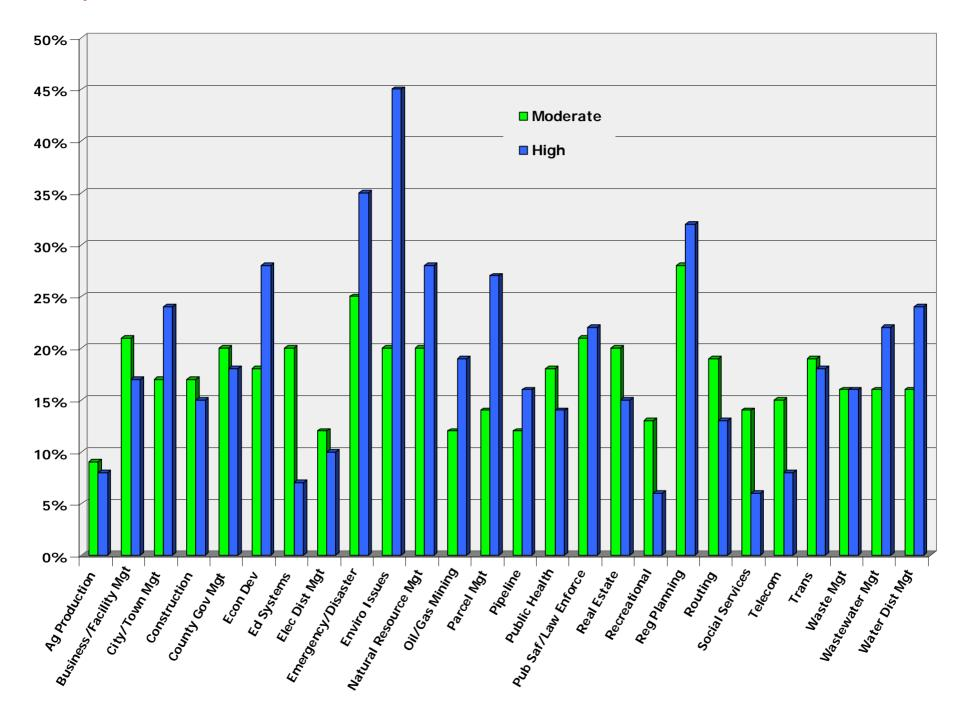
24 & 25. Share Geographic Data & Charge for Geographic Data



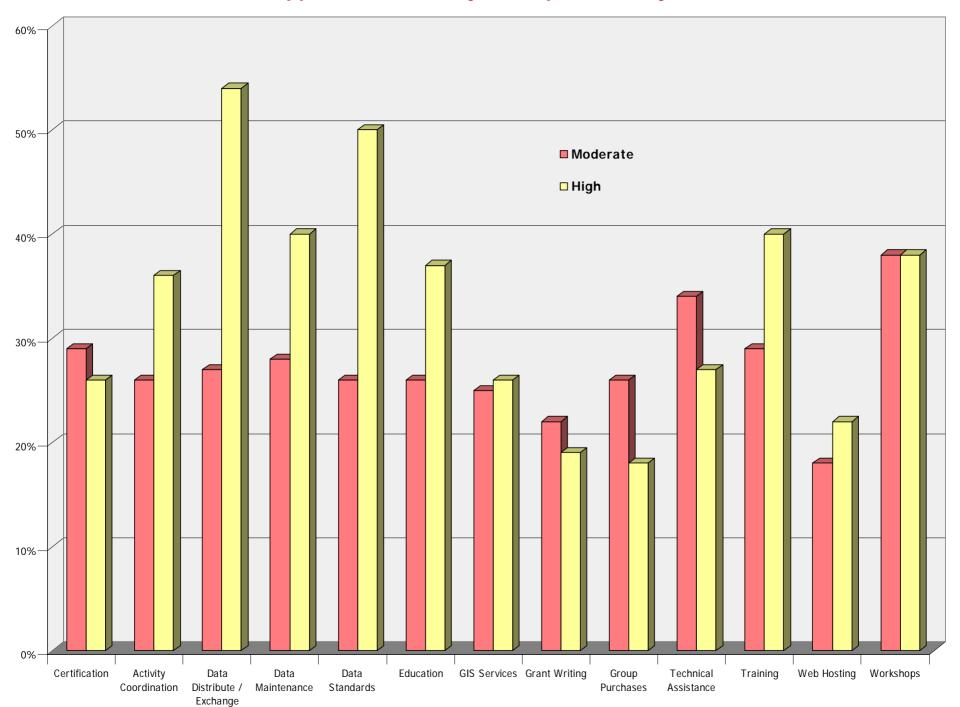
32. How Department is Utilizing GIS Technology

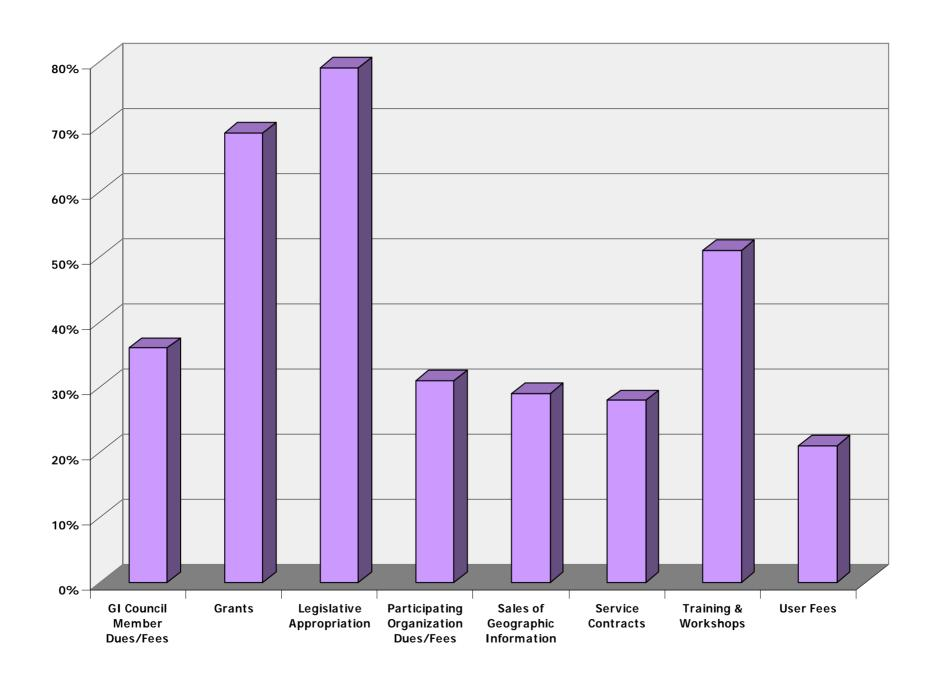


33. Department's Present or Future Need for GIS



36. Value of Activities or Support Provided to your Department by the OGI





39. A General, Statewide GIS Conference Would Be Beneficial

